Existing Facilities Information | Z5000 Houston Main Campus **Key Maps**

PART 1 - INTRODUCTION

1.01 **OVERVIEW**

A. The Houston Main Campus is broadly defined as the MD Anderson Cancer Center located within the greater Texas Medical Center campus. The MD Anderson Cancer Center Houston Campus is comprised of the North, Mid, South, and East Campuses. In addition, MD Anderson owns or leases facilities off campus, including the Fannin Holcombe Building. These campuses are briefly described and graphically represented within this Element.

1.02 **NORTH CAMPUS**

- A. The North Campus is comprised of several sites: the north side of Holcombe Boulevard (also known as North of Holcombe or Main Hospital) and the south side of Holcombe Boulevard. north of Brays Bayou. The western edge is Fannin Street and the eastern edge is bounded by Brays Bayou east of Braeswood Boulevard.
- B. The North of Holcombe site contains the original MD Anderson Cancer Center facilities. Until very recently, the majority of facility growth occurred on the North of Holcombe site. As a result, this site is very dense and opportunities for additional facility growth will require a more stringent enforcement of highest and best use and / or multi-institutional collaboration.

1.03 **MID CAMPUS**

- A. The Mid Campus is bordered by Brays Bayou to the north, Fannin Street to the west, Old Spanish Trail to the south and the current Texas Medical Center Brown Lot to the east.
- B. Its central location to the North and South Campuses provides an opportunity to locate functions that contribute to the synergy and connectivity of all four campuses.

1.04 **SOUTH CAMPUS**

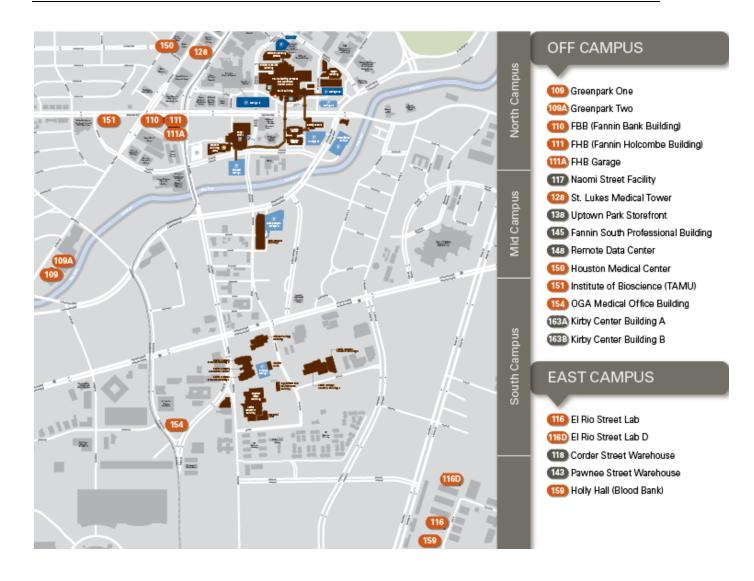
A. The South Campus is bordered by Old Spanish Trail to the north, Fannin Street / Knight Road to the west, El Paseo to the south and Cambridge Street to the east.

1.05 **EAST CAMPUS**

A. East campus buildings include support facilities and the El Rio Street Lab buildings.

Existing Facilities Information **Z5000** Houston Main Campus **Key Maps**

PART 2 - HOUSTON MAIN CAMPUS - ALL BUILDINGS



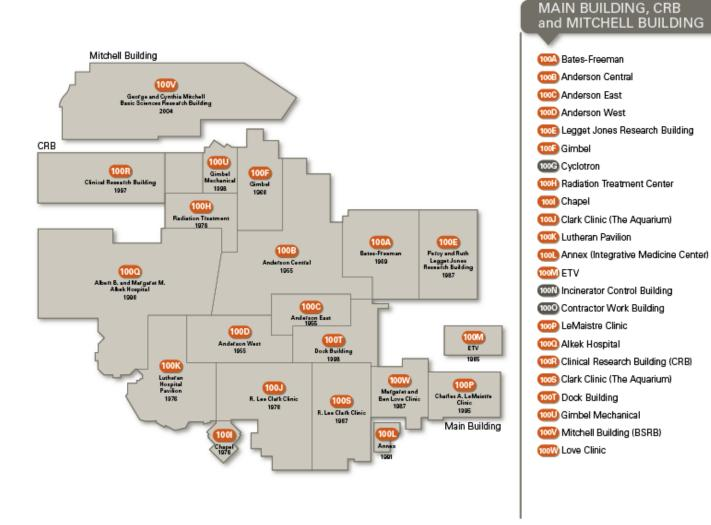
Existing Facilities Information **Z5000 Houston Main Campus Key Maps**

PART 3 - NORTH CAMPUS - ALL BUILDINGS



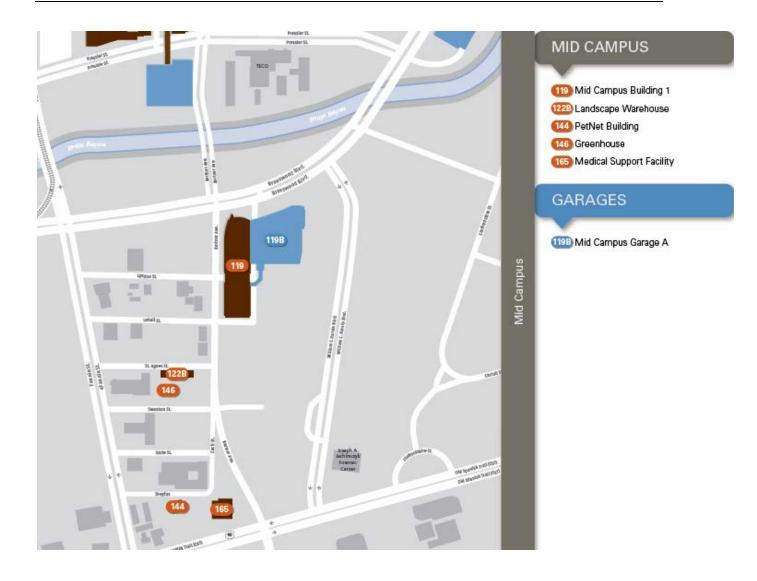
Existing Facilities Information **Z5000** Houston Main Campus **Key Maps**

PART 4 - NORTH CAMPUS - MAIN BUILDING



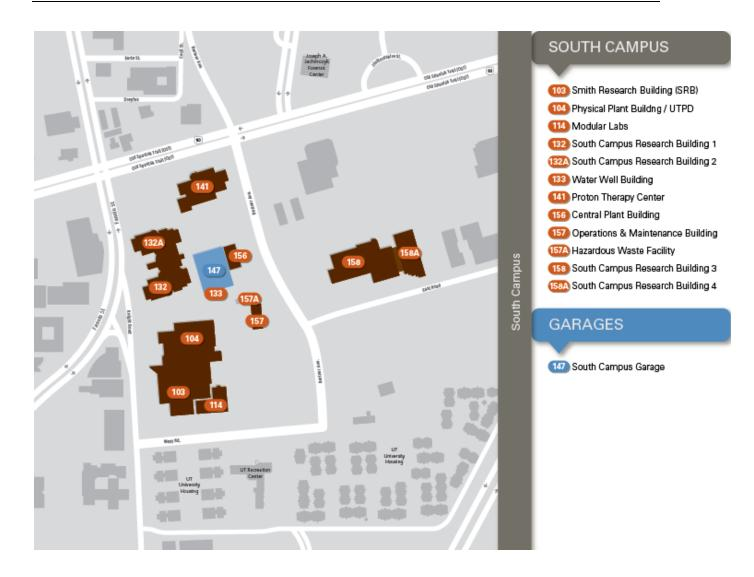
Existing Facilities Information **Z5000** Houston Main Campus **Key Maps**

PART 5 - MID CAMPUS



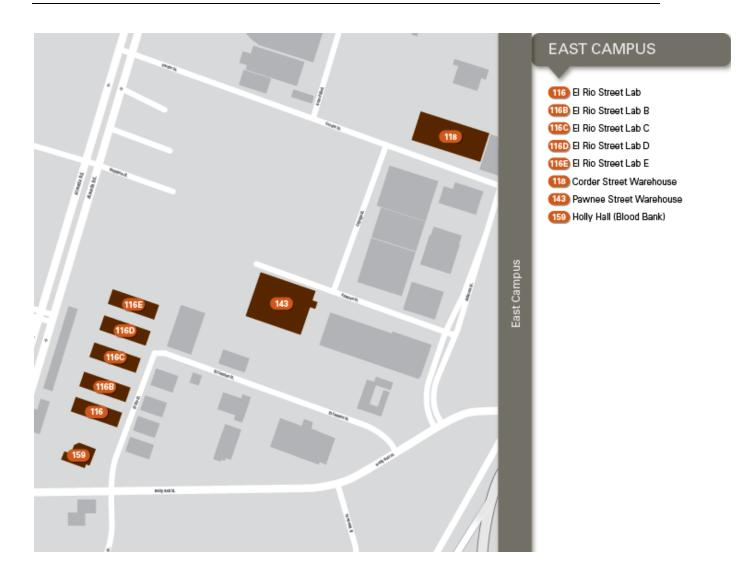
Existing Facilities Information **Z5000** Houston Main Campus **Key Maps**

PART 6 - SOUTH CAMPUS



Existing Facilities Information **Z5000 Houston Main Campus Key Maps**

PART 7 - EAST CAMPUS



Existing Facilities Information **Z5000** Houston Main Campus **Key Maps**

PART 8 - DOCUMENT REVISION HISTORY

| Issue | Date | Revision Description | Reviser |
|--------|----------|------------------------------|---------|
| | 11-01-07 | Initial Adoption of Element | |
| Rev. 1 | 06-11-13 | Updated main campus key maps | DOS |
| Rev. 2 | | | |
| Rev. 3 | | | |
| Rev. 4 | | | |
| Rev. 5 | | | |

END OF ELEMENT Z5000